

Picturesque British Columbia

F 5818 P5 Roba



Presented to
The Library

of the

University of Toronto

by

Ontario Historical Society

BRITISH CIMBIA







Picturesque British Columbia

ITS MAGNIFICENT MOUNTAIN AND RIVER SCENERY

THE PEAKS AND PASSES OF THE ROCKIES AND SELKIRKS

THE WEIRD FRASER CANON and the

KOOTENAY AND CROW'S NEST COUNTRY

THE BEAUTIFUL COAST CITIES OF VANCOUVER AND VICTORIA

PUBLISHER OF

SOUVENIRS of

Newfoundland Evangeline Land St. John Ouebec

Toronto Sault Ste. Marie Halifax Cape Breton Charlottetown Montreal Muskoka Detroit PUBLISHED BY

W. G. MacFARLANE

SATURDAY NIGHT BUILDING

TORONTO

PUBLISHER OF

SOUVENIRS of

Mackinac Island Winnipeg

Traverse Bay Resorts Port Arthur Rockies

Calgary All-Canada Vancouver Tacoma

Victoria Portland

Oregon, etc.




Banff Hotel, Canadian National Park

Canadian Pacific Railway



The Bow Valley, in the Canadian National Park

Canadian Pacific Railway




The Canadian Pacific Railway's splendid mountain hotel, The Banff, at the Banff Hot Springs in the Canadian National Park




Mount Rundle, one of the peaks surrounding the Bow Valley

Canadian Pacific Railway




Bow River Falls, Banff, Alberta


Canadian Pacific Railway



Mount Sir Donald, in the Selkirks Canadian Pacific Railway



Lake Louise, one of the Lakes in the Clouds
Canadian Pacific Railwa




Buffaloes in the Park, Banff

Canadian Pacific Railway



Paradise Valley, near Laggan



Valley of the Ten Peaks, near Laggan Canadian Pacific Railway




Twin Falls, Yoho Valley
Canadian Pacific Railway




Lakes in the Clouds, reached from the Station of Laggan. A Scene of Enchantment.

Canadian Pacific Railway



Mount Stephen and Halo

Canadian Pacific Railway




Cathedral Peak, near Field

Canadian Pacific Railway



Takakkaw




Hermit Range from Glacier Hotel

Canadian Pacific Railway




Emerald Lake, near Field

Canadian Pacific Railway



Foot of the Great Glacier




anadian Pacific Railway Hotel, Glacier House,





Mount Sir Donald and Eagle Peak, Selkirk Range

Canadian Pacific Railway



Crevasses in the Glacier

> Canadian Pacific Railway



The Loop, showing Four Tracks, near Glacier

Canadian Pacific Railway



The Four Tunnels, Fraser Canon

Canadian Pacific Railway




Cariboo Road Bridge, Fraser Canon

Canadian Pacific Railway




Hell's Gate, Fraser Canon



Mount Baker

Kamloops, a Ranching Centre





General View of Vancouver



Granville Street, Vancouver

Edwards Bros., Photo



Canadian Pacific Railway Terminus, Vancouver



Hastings Street, Vancouver





Forest Giants, Stanley Park, Vancouver

S. J. Thompson, Photo




English Bay, Vancouver

Edwards Bros., Photo

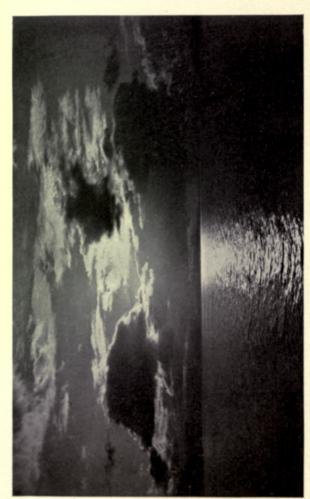


Surf at English Bay


Edwards Bros., Photo




Empress of China passing through Narrows, Vancouver



Moonlight on the Pacific, Vancouver



British Columbia Tooth Ficks



in the France River, R.C. ... too one Salmon




Salmon Running in the Fraser River

Edwards Bros., Photo



The Salmon Traps, Vancouver

S. J. Thompson, Photo



Capilano Canon, near Vancouver



Siwash Rock, Vancouver



The Big Tree, Stanley Park, Vancouver

Edwards Bros., Photo




New Westminster-General View and Street Scene




Totem Poles


Canadian Pacific Railway



Fernie and Coke Ovens



Victoria Avenue, Fernie, B.C.




Cranbrook, B.C.




The Loop, Crow's Nest Pass, B.C.



Crow's Nest Mountain, B.C.




Cave Falls, Crow's Nest Pass



.



Nelson and the Kootenay River



Nelson, from across the Kootenay River




Nelson, from the Hall Mine Smelter



Main Street, Trail, the Smelter Town

Canadian Pacific Railway



Court House

Bank of Montreal Rossland Buildings

New Post Office



Centre Star Mine

War Eagle, Le Roi, Josie and No. 1 Mine ROSSLAND MINES

Le Roi Shaft House




Columbia Avenue, Rossland


Canadian Pacific Railway




General View of Rossland, showing the Le Roi Mine

Phænix, towards old Ironsides Mill





Granby Smelter and Offices, Grand Forks






Parliament Building, Victoria, B.C.



Government Street, Victoria, B.C.




The Gorge, Victoria, B.C.



The Swan Pond, Beacon Hill Park, Victoria, B.C.



Fountain, Beacon Hill Park



H. M. Warships, Esquimalt Harbor, Victoria




Warship Entering Dry Dock, Esquimalt



Indians Racing in War Canoes





F 5818 P5 Picturesque British Columb

PLEASE DO NOT REMOVE
CARDS OR SLIPS FROM THIS POCKE

UNIVERSITY OF TORONTO LIBRARY

